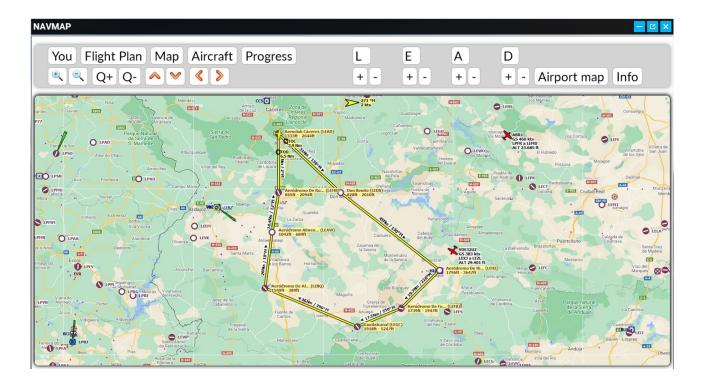
Ingamepanel NAVMAP v2.0.1 - Microsoft Flight Simulator

Sim Update 10 compatible

The most famous and powerful utility for flight simulators now integrated into your cockpit. Using Little Navmap webserver with this new and optimized ingamepanel for Flight Simulator you will can follow your flight like from the main app, with all options:

- Background color fixed. Now minimized mode works ok.
- New font for better readability.
- Now with mouse wheel control and map movements by clicking on it.
- Any window size. You can resize the map as you like.
- OSM and basemap from Little Navmap with your favourite theme.
- Layers of airspaces, with all airports and airfields in the world, all controlled spaces, all VORs and all NDBs.
- Aircraft data and progress. All datas are updated every fraction of second.
- Airports data with METAR, frequencies, runways, services...
- Airplane movement and panel data update rate more adjusted for smoother map.
- Internal performance improvements for greater compatibility with Flight Simulator.
- Font size larger to better legibility into VR
- Resize events better
- Fully resizable window in any mode: window, full screen and VR
- The size of the buttons and the map are proportionally adapted, keeping the size of the map text always fixed.
- Now it is allowed to search any ICAO of less than 4 characters. Spaces can be inserted at any position in the name.
- v2.0 fastest ever!



HOW TO INSTALL

1) Unzip the folder **fs-base-ingamepanels-navmap** in the Community folder of Flight Simulator.

--web

3) Open Little Navmap and run the webserver.

File Flight Plan	n Map View	v Weather	Userpoints	Logbook	Aircraft	Scenery Library	Тоо	Is Window Help	
🔒 🗋 💆	1 de la calenda	合 [+]		a 💑	-	Q Q		Flight Simulator Connection	Ctrl+Shift+C
6 2 0	de Et	e e	* +	XO	7	7	~	Run Webserver	
Flight Planning	· ··/ •6							Open Webserver Page in Browser	
Flight Plan 🗵	Flight Plan Rer		•▶₿.	Y	- Alert			Reset all Messages Reset all Settings and Restart	
3.500 ft			8	1	P ¥.			Save Options and Application State	
Aeroclub Cácere Cáceres (LEAD) 205 nm, 1 h 59 i		vay 11L to A	eroclub			Arrovo		Files and Directories	
Ident	Reg	ion	Name				@	Options	Ctrl+Shift+,

Remember open Little Navmap before starting Flight Simulator

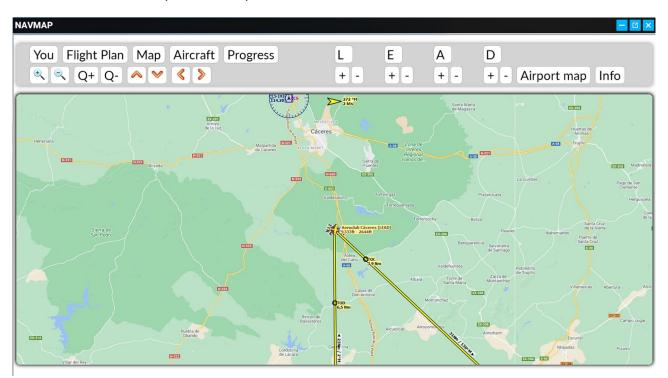
When you start the flight you will see a new option **NAVMAP** in the options panel. Click on it and the map will open.

VERY IMPORTANT

If you update your Little Navmap, you will have to copy the **web folder** again from this zip file.

OPTIONS

You.- Center the map and the plane will be follow.



Flight Plan.- Show all waypoints in a table of your current flight plan.

You Aircraft Progress										
Ae	roclub Clicer	es (LEAD) Pista 11L a Aero	club Clicere	s (LEAD)						
/ .0				0 (22/ (2))						
20	5 Nm, 1 h 5	9 m								
	,									
lo	dentificador Reg	In Nombre	Procedimiento	Aerov⊡a o Procedimiento	Restricciin ft/kts	Tipo	Frecuencia MHz/kHz/Cha.	Rango Nm	Curso IM	Course E IT
•	LEAD	Aeroclub CIceres	Partida							
0	LEDN	Don Benito							136	133
0	LEHI	Aer Idromo De Hinojosa Del Duque							130	128
00	LEFB	AerIdromo De Fuente Obejuna							228	225
0	LEGC	Guadalcanal							250	248
•	LEBQ	Aer dromo De Alconera							296	293
0	LEAW	Aer Idromo Almendralejo							10	7
0	LEMB	Aer dromo De Royanejos							12	9
0	LEAD	Aeroclub C Ceres	Destino						2	360

NAVMAP You Flight Plan Map Aircraft Progress L Ε Α D 🔍 🔍 Q+ Q- 🙈 💙 < > + -+ -+ - Airport map Info + ccs 271 °M 2 kts N-502 O LENS NEX de la Lu N-S21 O LEGU ABR1 GS 460 kts LPFR a LEMD ALT 23.685 ft E-90 O LEF O LPA Pont cle Si O/LEW EO LPAO 0 N-523 0 Cabeção Be dajoz vez O C -0 E 0 Ô O LEVK 125 0 C LEFC 0 1.4 N-420 0 Monsaraz O LPRG Mou 173Nm Guadakanal (LEGC 1918ft - 5247ft A-45 0 10 N-420 A-32 INE STATE N-453

Map.- Show your current flight plan fit in the map.

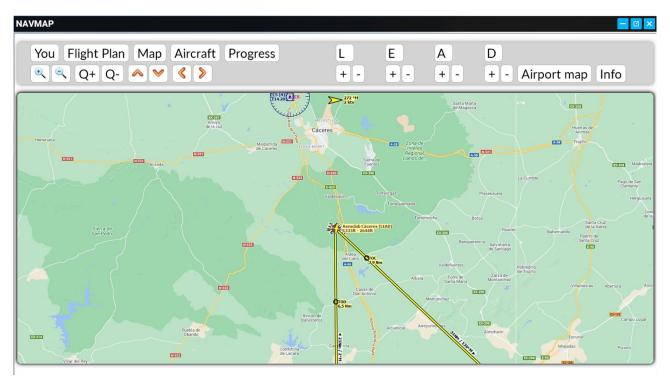
Aircraft.- Show data of your plane.

AVMAP		
You Flight P	Plan Progress	
🔉 XPE573 - [Diamond, DA40	1
User Aeronave		
TItulo:	DA40-NG Asobo	D
L0nea a0rea:	XPE573	
NImero de Vuel	o: XPE573	
Tipo:	DA40	
Registraci0n:	XPE573	
Modelo:	Diamond	
Envergadura:	37 ft	
Peso y Combust	ible	
M⊡x Peso Bruto:		2.822 lbs
Peso bruto:		2.461 lbs
Peso en vaclo:	Peso en vac□o:	
Peso SIN combu	sitble (Zero Fuel):	2.324 lbs
Total de Carga (Payload): 340 lb		340 lbs
		137 lbs, 20 gal

Progress.- Show current datas from your aircraft.

NAVMAP		
You Flight P	lan Aircraft	
🔉 XPE573 - D	Diamond, DA	40
No Active Flight Pl	lan Leg.	
D⊡a y Hora: 21/0 Hora Local:	02/2021 10:30 11:30 UTC+0	
Aeronave		
Rumbo: Ruta: Flujo de combust	1030 1640 tible: 1 pph, 0 g	M
Altitud		
Indicado: Actual: Arriba de Tierra: Elevaciûn de tierr Velocidad		
Indicado:		kts

Airport Map.- Show the selected airport centered into the map.



Info.- Show all information about the selected airport.

You Flight Plan Aircraft Progress

Airport

Runways - Com Frequencies - Procedures - Weather

Aeroclub Cáceres (LEAD) *----

City:	Aldea Del Cano					
Elevation:	1.333 ft					
Magnetic declination: 2,7° West						
Sunrise and sunset:	6:42, 18:35 UTC (civil twilight, real date)					
Coordinates:	39° 19' 45,77" N 6° 20' 50,90" W					

Facilities

Aprons

TIPS

Q+ and Q- allow change the quality of the map image

If you move the map with the orange cursors then the map won't follow the aircraft until you press "You" button again.

If you update the Little Navmap software, remember copy the web folder again from this zip

All options have been adapted for an optimal virtual reality experience







www.flightsimulator.me